

**Seamless and Universal** 

**GPS Coverage Extension** 

# **SubWAVE<sup>TM</sup>**

for Mines



# GPS Coverage Extension to support

# underground operations

Mining operations come with a set of dangers and threats, especially in inhospitable underground environment.

To ensure workers safe and healthy work conditions, technology is of great help, particularly when it comes to locating the assets in this galleries maze.

But since those technologies have been designed to address

specific use cases, multiple costly deployments complexify the monitoring and miss the point.

To keep mining operators from investing in costly new equipment, Syntony designed a solution to extend GPS coverage to underground mines: SubWAVE<sup>TM</sup>. Fully compatible with already deployed GPS receivers in open

pits, SubWAVE™ addresses all the underground location use cases at once.

Available with several modes of accuracy dedicated to specific usage, the solution provides a seamless extension of the natural GPS coverage, enabling homogenic outdoor/indoor monitoring, at optimized cost.



As the standard for worldwide geolocation, GPS positioning is used everyday in open pits with efficency, but cannot reach underground exploitations.

With SubWAVE™, it has become available everywhere.

# **Mining automation**


The mining sector is covered by multiple challenges where teleremote operations is consistently promoted.

In order to optimize operational matters, Syntony GNSS helps to increase very consequently the accuracy that the operator needs in any situation with distant machines.

From collision avoidance to accurate control for day-today activities, the SubWAVE<sup>TM</sup> technology enhances the precision of each operation.

Its compatibility with existing systems and infrastructure is optimal and makes its integrity possible with any of your current machines and devices.

Furthermore, no blind zone appears anymore thanks to the full coverage of its GPS signal through all equipped galleries.



# Haulage & workforce tracking indoor/outdoor



The SubWAVE™ technology spreads the GPS signal all along the indoor environment of the mine and in perfect synchronization with the outdoor GPS signal.

This seamless feature without any delay, makes then possible the tracking of all employees or machines located either inside or outside the mine.

Moreover, this technology leads to embrace several use cases:

asset tracking, ore tracking, dump tracking, global productivity.

The full compatibility of SubWAVE™ with all your current infrastructure and machines makes its installation fast and efficient.

Choose the SubWAVE™ system in order to get control of all your operations, both inside and outside the mine.

## **Ventilation-on-demand**


Ventilation systems in mines are crucial for the workers' safety. But since they cannot be located with accuracy within mines, those systems run 24 hours a day, just in case there is someone in the area.

This default mode of operations generates extra costs that can be optimized. With SubWAVE™ GPS

Coverage Extension and the ability to locate workers in the mine, venting systems can be activated only on demand, offering up to 25% operating costs saving.

Besides, if any malfunction of the ventilation is spotted, workers in the area can be immediately identified and informed. With GPS-enabled

location, maintenance workers can be guided to malfunctioning vents, enhancing the response time and shortening the shutdown of operations.



# Indoor RTK for people and machines positioning

Similar to what is available outside to enhance standard GPS positioning precision, Syntony GNSS developed a specific augmentation software narrowing down accuracy to meter-level.

The error budget encountered underground is very specific to the environment and antennas, and therefore we need to take into account these specificities to achieve high accuracy.

This feature can be deployed directly on the

receivers, or on the centralized positioning server, to optimize costs.

Once installed on the server-side, Syntony's Augmentation Software is provided with raw GPS data from receivers and computes their positions.

Management systems can monitor every asset in the mine with a meter-level precision, with the same receivers they already use.

	SubWAVE™	SubWAVE™ with Augmentation Software on Centralized Server
Compatibility with standard GPS chipsets		
Precision level	Decameter CEP*	Submeter CEP*
Typical Use cases	<ul><li>- Emergency calls location</li><li>- Ventilation-on-demand</li><li>- Flow monitoring</li></ul>	- Vehicles & machines guidance - Autonomous driving
	•	Q

\*CEP: Circular Error Probable

## **SubWAVE™ Main Benefits**





SubWAVE™ is a real-time GPS\* emulator providing signal in facilities out-of-range from natural GPS.

Using telecom network to broadcast, SubWAVE™ emulates GPS\* signal matching real coordinates, computable by standard chipsets.

Since almost every portable device has a GPS positioning feature, SubWAVE™ allows majority of trackers to keep working underground.

Zone-based or continuous along a path, SubWAVE™ enables efficient positioning, everywhere.

#### Extension of Universal technology



► Real-time GPS\* emulation allowing continuity of GPS service where it cannot naturally get



Seamless transition between outdoor and underground Receivers will not even notice they switched to Synthetic GPS

#### **Easy implementation**



Use of existing telecom infrastructure GPS signal is broadcast through leaky feeders used for coms, or antennas



Compatible with existing equipment P25, TETRA equipment, or even smartphones equipped with standard GPS chipset

#### **Built to evolve with your requirements**



► Software-defined-radio architecture allowing remote updates New GNSS constellations, algorithms enhancing precision, etc.

\* SubWAVE™ is available with all other GNSS Constellations: Galileo, BeiDou, IRNSS NavIC, GLONASS, QZSS

# They trust us




## Coordinating Safety Forces in entire Stockholm transportation network with GPS

action throughout Stockholm's GPS underground as well. transportation network, SL uses GPS to position its teams on It allows precise monitoring of ground. This positioning allows the assets locations at all times, both operator to call on the closest team above and underground. Third from an incident to intervene fast parties like Rescue Forces, or even and accordingly.

signals in stations and tunnels, precious lives, time, and money.

coordinate safety forces SubWAVE™ enables this use of

the public dialing an emergency By providing real-time GPS call benefit from this too, saving





## Enabling trucks platooning in road tunnels by providing GPS signal underground

technology, the "Tunnel du Mont to autonomous driving protocols Blanc" operator needs GPS signal based on GPS signal. Besides, to conduct tests in its facility. This all users of the tunnel will benefit GPS feed will be used by trucks from this test campaign, as GPS to position themselves along is universal. Guidance services the tunnel and then be able to and emergency call location will add a vehicle-to-vehicle (V2V) be extended to the inside of the communication to get closer to tunnel, with common apps like each other, forming a compact Google Maps or Waze. autonomous line.

develop truck platooning This technique will open the way






### Enabling PTC active management in depot with poor GPS reception

Operations did not allow Amtrak SubWAVE<sup>TM</sup> solution has offered poor GPS signal.

to occupy main track in a non- meet safety standards. enforceable PTC state and was not FRA compliant.

Hiawatha trains to select track and the GPS coverage extension inside be PTC active inside a depot due to the depot where GPS repeaters did not work, allowing locomotives to locate their position and be PTC This required the locomotive (positive train control) active to







### For more information

Visit our website: syntony-gnss.com

Contact us: contact@syntony.fr

#### Follow us:









### **Syntony Offices**



TOULOUSE - PARIS - NEW YORK - SAN FRANCISCO - MONTREAL