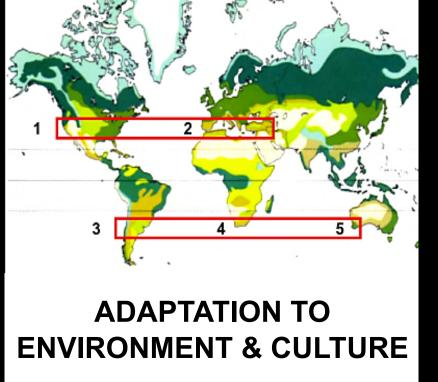
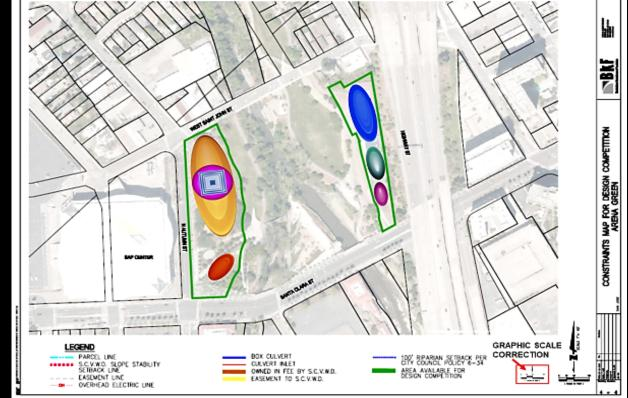


"ONE EARTH"





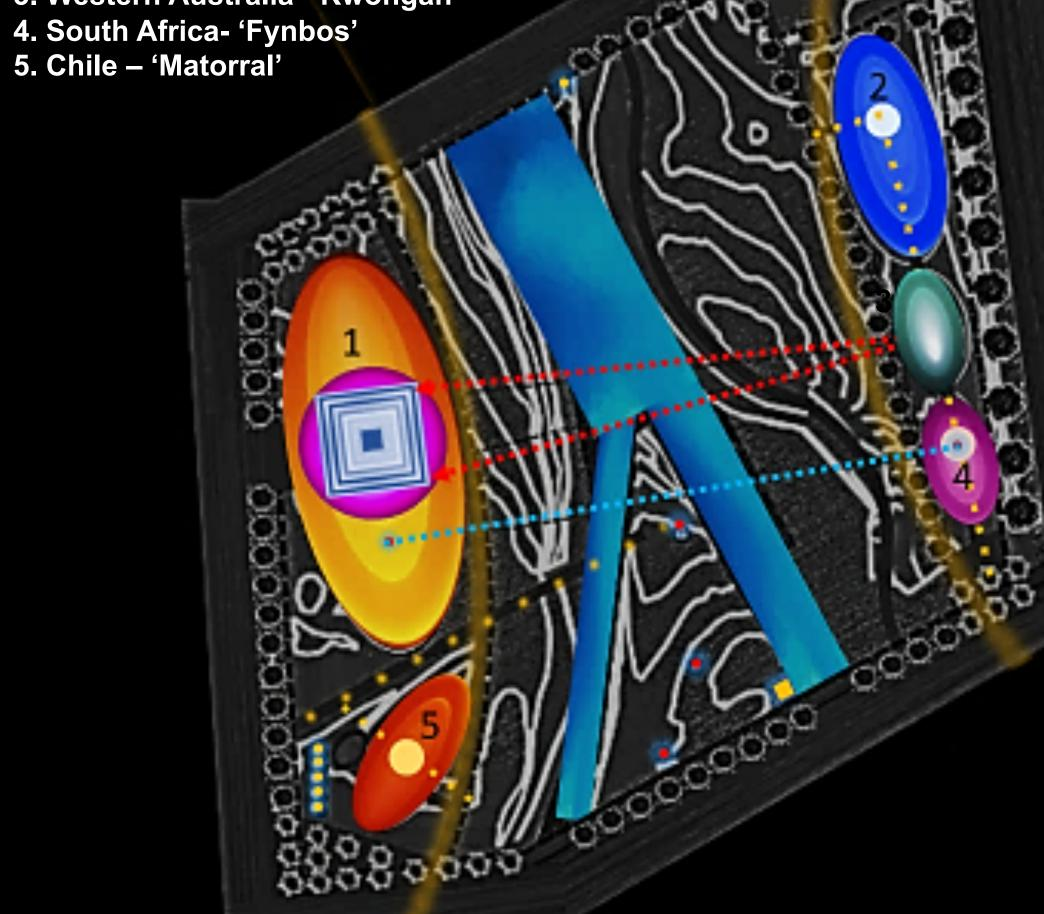


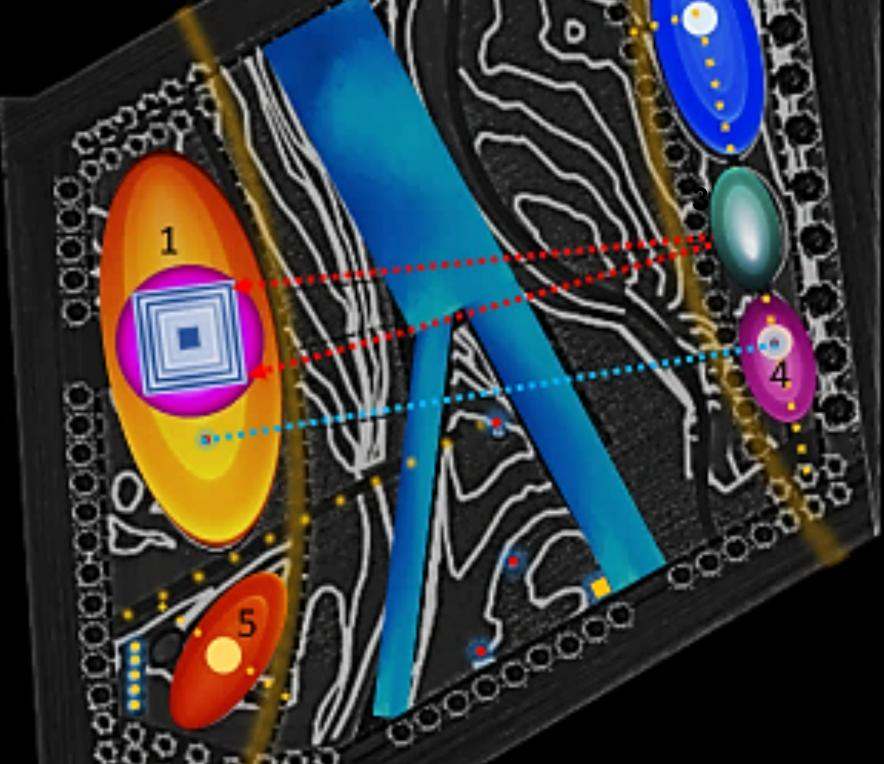
CONSTRAINTS MAP

FIVE MEDITERRANEAN WORLD BIOMES 1. California - 'Chaparral'

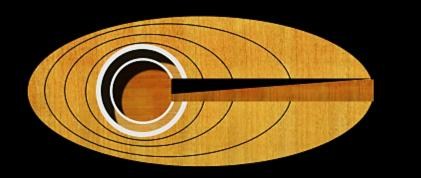
2. Mediterranean – 'Maquis' 3. Western Australia- 'Kwongan'


4. South Africa- 'Fynbos'






SITE NIGHT LIGHTING CONCEPT

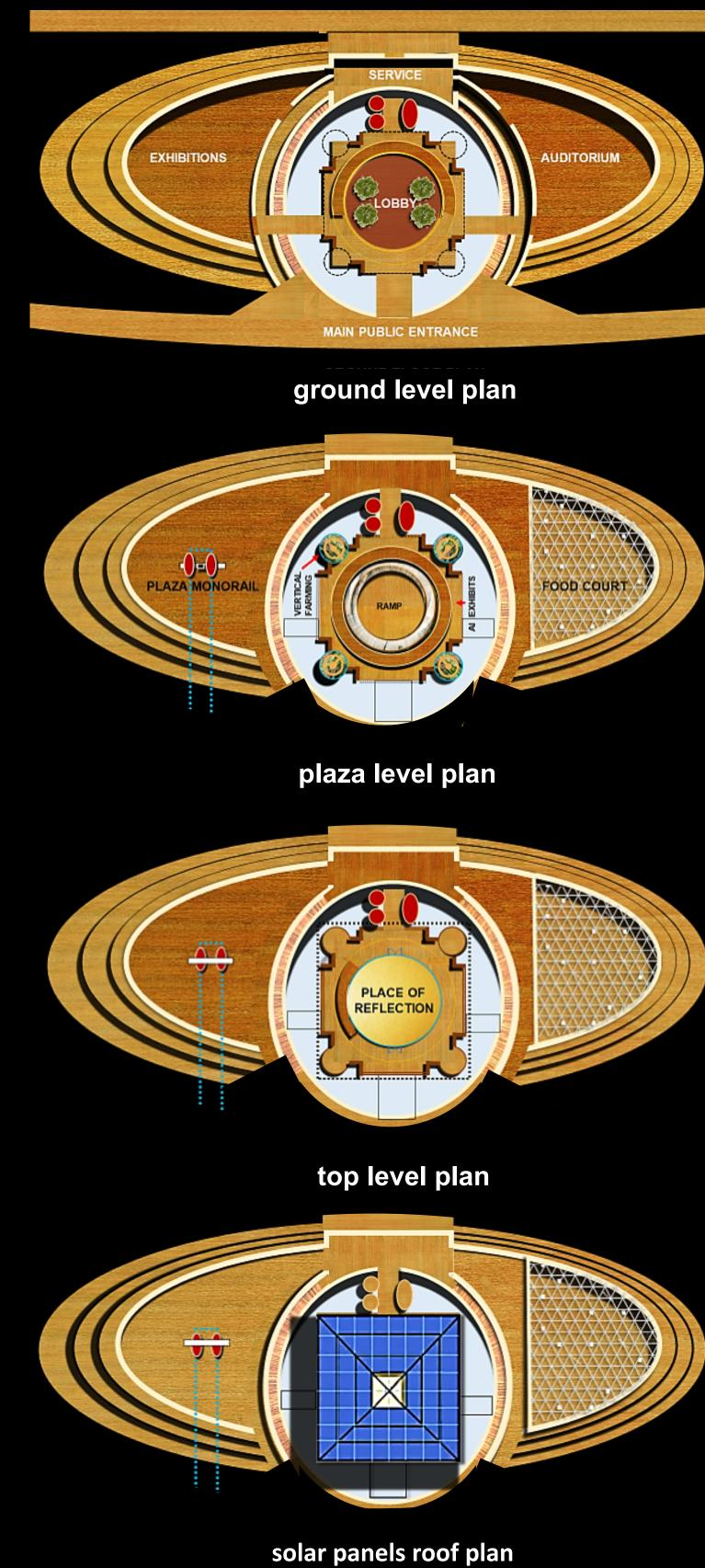












CONNECTING NATURE, PEOPLE, CITIES & TECHNOLOGY

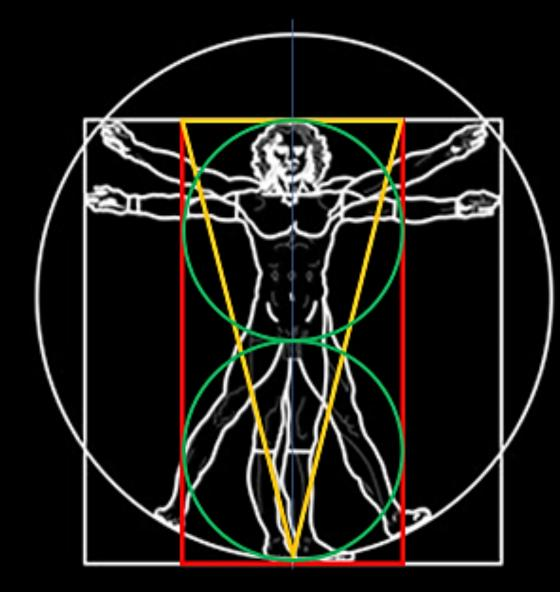
ICONIC LANDMARK PLANS

200'



"ONE EARTH"

ICONIC LANDMARK. EAST ELEVATION. VERTICAL FARMING. GRAPHIC SCALE



ONLY ISOSCELES TRIANGLE DEFINING GOLDEN RATIO FIBONACCI HUMAN SCALE



SO AS ABOVE, SO AS BELOW

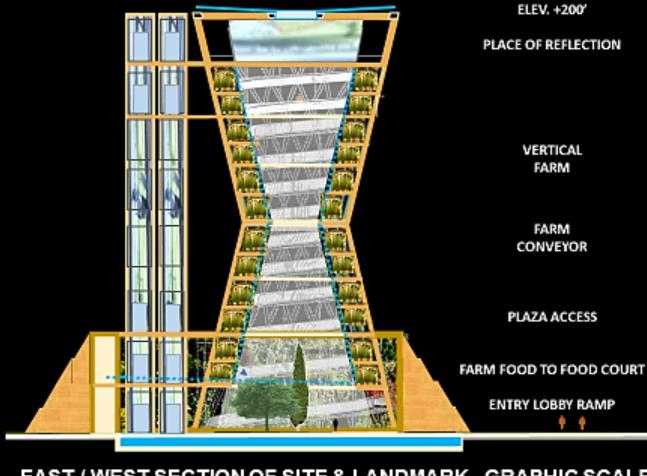
ROOF SOLAR PANELS

PROJECT SUMMARY

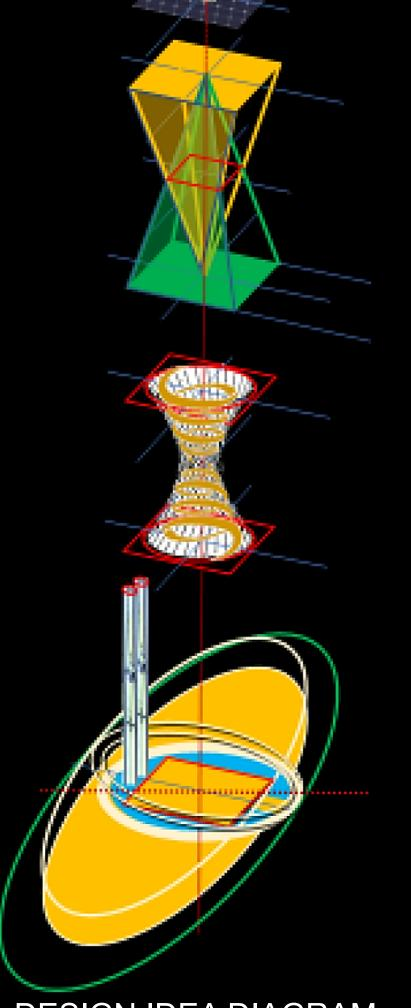
Our iconic Landmark is a 'community gift' in the form of a Tree of Life. This heuristic metaphor symbolizes humankind's inseparable link with earth. Within the Landmark, a spiraling rotunda of innovations presents past, current, future dreams guided by artificial intelligence (AI) powered storytelling. An environmental ethos of vertical farming pods and living walls sustains California's Chaparral ecology, while invoking in its laminated timber construction net-zero design principles. At night, color fields illuminate the two rivers and undulating earthen mounds, inspiring emotional effects of luminosity and transcendent visions: "So as Above, So as Below": One Earth.





NORTH / SOUTH SECTION OF LANDMARK - TIMBER CONSTRUCTION - MIXED MODE A/C - GRAPHIC SCALE



EAST / WEST SECTION OF SITE & LANDMARK . GRAPHIC SCALE







200'

ICON LANDMARK - SPIRALING ROTUNDA OF INNOVATION DESIGN IDEA DIAGRAM

NIGHT ILLUMINATION STUDY OF ICONIC LANDMARK